

Publications Transmittal

Transmittal Number	Date	
PT 13-036	May 2013	
Publication Title / Publication Number		
Utilities Manual M 22-87.06		
Originating Organization		
HQ Development Division, Design Office - Utilities, Railroads, and Agreements Section		

Remarks and Instructions

The complete manual, revision packages, and individual chapters can be accessed at www.wsdot.wa.gov/publications/manuals/m22-87.htm.

For updating printed manuals, page numbers indicating portions of the manual that are to be removed and replaced are shown below.

Chapter	Remove Pages	Insert Pages
Title Page	i – ii	i – ii
Chapter 9 Control Zone Guidelines	9-5 – 9-6 9-21 – 9-22	9-5 – 9-6 9-21 – 9-22

Please contact Rhonda Wiest at 360-705-7318 or WiestR@wsdot.wa.gov with comments, questions, or suggestions for improvement to the manual.

To get the latest information, please sign up for email updates for individual publications at www.wsdot.wa.gov/publications/manuals/.

Washington State Department of Transportation Utilities, Railroads, and Agreements Section PO Box 47329 Olympia, WA 98504-7329

Approved By	Signature



Utilities Manual

M 22-87.06

May 2013

Americans with Disabilities Act (ADA) Information

Materials can be provided in alternative formats by calling the ADA Compliance Manager at 360-705-7097. Persons who are deaf or hard of hearing may contact that number via the Washington Relay Service at 7-1-1.

Title VI Notice to the Public

It is Washington State Department of Transportation (WSDOT) policy to ensure no person shall, on the grounds of race, color, national origin, or sex, as provided by Title VI of the Civil Rights Act of 1964, be excluded from participation in, be denied the benefits of, or be otherwise discriminated against under any of its federally funded programs and activities. Any person who believes his/her Title VI protection has been violated may file a complaint with WSDOT's Office of Equal Opportunity (OEO). For Title VI complaint forms and advice, please contact OEO's Title VI Coordinator at 360-705-7082 or 509-324-6018.

To get the latest information on WSDOT publications, sign up for individual email updates at www.wsdot.wa.gov/publications/manuals.

Washington State Department of Transportation Development Division, Design Office PO Box 47329 Olympia, WA 98504-7329 www.wsdot.wa.gov/utilities Chapter 9 Control Zone Guidelines

(2) Determining the Control Zone Distance for Various Highway Geometric Conditions

Control Zone distance at a particular location is determined using the following methods. Choose one of the six Conditions with matching highway section characteristics and follow the listed steps and instructions. The table referred to in this section is the Clear Zone Distance Table (see Figure 900-9).

(3) Cut Sections: Conditions 1, 2, 3, and 4

(a) Cut Section: Condition 1

· No ditch

• Backslopes of 3H:1V or flatter

The Control Zone is read directly from the table based on posted speed, average daily traffic (ADT), and backslope.

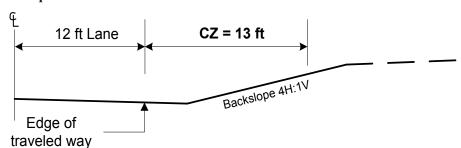
Step 1: Locate posted speed

Step 2: Locate ADT

Step 3: Locate backslope

Step 4: Read CZ directly from table

Example:



Step 1: Speed is 45 mph

Step 2: Traffic is 1900 ADT

Step 3: Backslope is 4H:1V

Step 4: Read 13 feet directly from table

Control Zone = 13 feet

Control Zone Cut Section: Condition 1
Figure 900-3

Control Zone Guidelines Chapter 9

(b) Cut Section: Condition 2

- Ditch foreslopes of 4H:1V or flatter
- For all backslopes, use 10H:1V cut section in calculations

The Control Zone distance is the greater of:

1. Read directly from the table based on posted speed, average daily traffic (ADT), and a backslope of 10H:1V.

Step 1: Locate posted speed

Step 2: Locate ADT

Step 3: Use backslope of 10H:1V

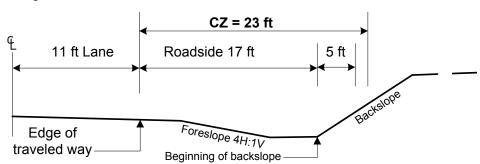
Step 4: Read directly from table

2. Five feet beyond the roadside width.

Step 1: Locate roadside width

Step 2: Add 5 feet to the roadside width

Example:



1. Step 1: Speed is 55 mph

Step 2: Traffic is 4200 ADT

Step 3: Foreslope 4H:1V or flatter: use a backslope of 10H:1V (from table)

Step 4: Read 23 feet directly from table

2. Step 1: Roadside width is 17 feet

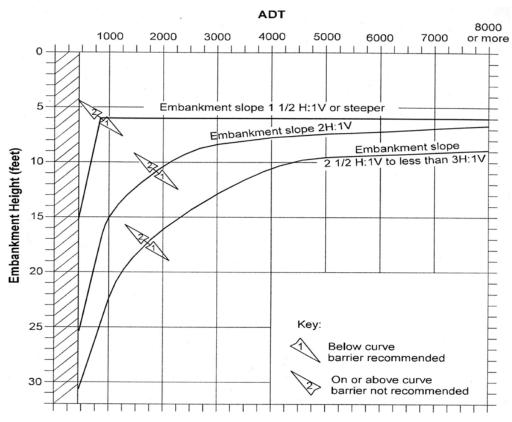
Step 2: 17 feet plus 5 feet = 22 feet

Solution = Greater of: 1. = 23 feet or 2. = 22 feet

Control Zone = 23 feet

Control Zone Cut Section: Condition 2
Figure 900-4

Chapter 9 Control Zone Guidelines



Note: Routes with ADTs under 400 may be evaluated on a case-by-case basis.

Guidelines for Embankment Barrier Figure 900-16

(c) Variables for the Cost-Effective Selection Procedure (CESP)

The following AASHTO cost factors¹ will be used in the CESP formula until otherwise notified by WSDOT:

• Fatality collision: \$4,165,000

Severe injury collision: \$350,000Moderate injury collision: \$75,000

• Slight injury collision: \$40,000

• Property Damage Only (PDO) collision: \$7,000

Use the following guidance when calculating with the CESP formula:

- Traffic Growth Rate: Use 5% unless otherwise indicated by WSDOT.
- **Severity Index:** 3.6 for 40 mph, 4.2 for 50 mph, 5.0 for 60 mph, and 6.0 for 70 mph.
- **Project Life:** Life of the existing or new pole.
- **Discount Rate:** The rate shall be equal to the weighted rate average cost of capital for each utility.

¹ The WSDOT Statewide Travel and Collision Data Office (STCDO) has applied inflation to the AASHTO cost factors to bring the numbers current as of July 2009.

Control Zone Guidelines Chapter 9

- **Cost of Installation:** Determined by the utility for the installation being evaluated.
- **Cost of Repair:** Determined by the utility for the installation being evaluated.
- Maintenance Cost per Year: Determined by the utility for the installation being evaluated.
- Salvage Value: Determined by the utility for the installation being evaluated.

(d) Initial Encroachment Frequency

The initial encroachment frequency factors should be as follows:

Highway Type	Initial Encroachment Frequency (encroachment/mile/year)	
Rural Interstate	0.0009 ADT	
Rural Multilane Divided Highway	0.00059 ADT	
Wide Rural Two-Lane Highway (Roadbed > 36 ft)	0.000742 ADT	
Narrow Rural Two-Lane Highway (Roadbed < 36 ft)	0.00121 ADT	
Urban Interstate	0.0009 ADT	
Urban Multilane Divided Highway	0.0009 ADT	
Urban Street	0.00133 ADT	

Encroachment Frequency Factors Figure 900-17

900.14 The 5/15 Rule for Location II Objects

Requests for reclassification of existing or relocated utility objects complying with all the following <u>requirements</u> may supersede the Engineering Analysis and Cost-Effective Selection Procedure requirements of the reclassification process.

(1) Requirements

- There are no feasible alternative measures for compliance with Control Zone Objective 2 (see 900.03).
- The utility object must be located 15 feet or more from the edge of the through lane.
- The utility object must be located within 5 feet of the highway right of way line.
- The utility object must not be located within an area of concentrated utility object accidents.
- The utility object must not have a recorded accident history.

In these situations, it will be considered cost-effective for Location II Objects to remain within the highway right of way. The Engineering Analysis will consist of a utility-provided written statement that all of the above conditions are met.

Page 9-22 WSDOT Utilities Manual M 22-87.06
May 2013