

SR 202 Corridor Studies

Fall City Community Association

```
244<sup>th</sup> Ave NE to 324<sup>th</sup> Ave SE 324<sup>th</sup> Ave SE to SR 203
```

Maan Sidhu, King Area Traffic Engineer, NW Region Traffic Thomas A. Noyes, Sr. Transportation Planner, MoM Division

January 4, 2022

SR 202 Corridor Studies

Tonight's Meeting

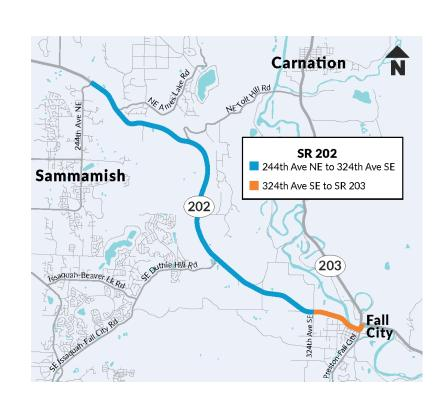
- Recap: Study Purpose & Background
- Community Outreach
- SR 202 Corridor Existing Needs
- Evaluation criteria / screening process
- Recommendations
- Next Steps



SR 202 Studies Context

244th Ave NE to 324th Ave SE

- Primarily safety-focused
- Understand community priorities and roadway issues
- Identify strategies to address:
 - Traveler safety
 - Roadway operations
 - Intersection performance



SR 202 Studies Context

324th Ave SE to SR 203 – Fall City

- Understand community priorities and roadway issues
- Document community vision
- Identify strategies to address:
 - Pedestrian and traveler safety
 - Multimodal access



Study Partners

- King County Roads Division
- King County Transportation Planning
- King County Metro
- Snoqualmie Valley School District
- Washington State Patrol
- Fall City Community Association
- Puget Sound Regional Council
- Tribes

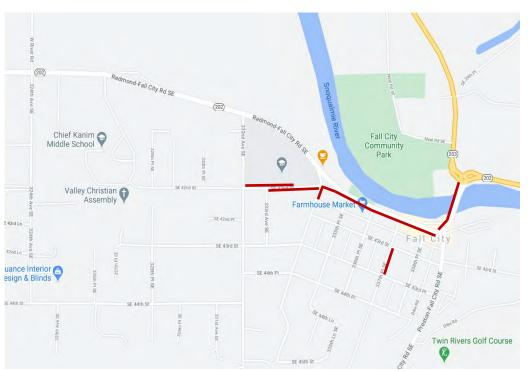


Problem Statement

SR 202 in Fall City lacks complete pedestrian facilities and has documented performance issues.



Pedestrian Connectivity in Fall City







Communications and Outreach

- Web survey (724 responses!)
 - Trip purpose
 - Origins and Destinations
 - User needs & perspectives
- Online open house
- Webpage, online resources



he Washington State
Department of Transportation
(WSDOT) seeks community
input on two corridor studies along
SR 202. One study will focus on
SR 202 between 244th Ave NE to
324th Ave SE, and the second study
will cover SR 202 between 324th Ave
SE and SR 203 in Fall City.

Input from residents, business owners, and road users will help shape this planning work. These studies will set the stage to pursue future funding for the design and construction of highway improvements.



SUMMER/FALL 2020

BACKGROUND

SR 202 from 244th Avenue NE to 324th Avenue SE


SR 202 in Fall City

SR 202 within Fall City has gaps in pedestrian facilities between recreational areas, residential neighborhoods, and businesses in Fall City. The intersection of Preston-Fall City Road also remains unimproved since the completion of the roundabout at the intersection of SR 202 and SR 203. This study will assess corridor needs for SR 202 afto study will assess corridor needs for SR 202 from the 324th Ave SE intersection to the roundabout junction at SR 203. It will document strategles to improve operations, safety performance, and accessibility for all users.



Intersections









Evaluation Criteria


- Safety (consistency with Target Zero, Crashreduction, etc.)
- Accessibility (pedestrian connectivity, access to transit)
- Constructability (cost, technical feasibility, etc.)
- Community Support (including preserving community character)

SR 202 in Downtown Fall City





SR 202 Corridor - Ames Lake Road



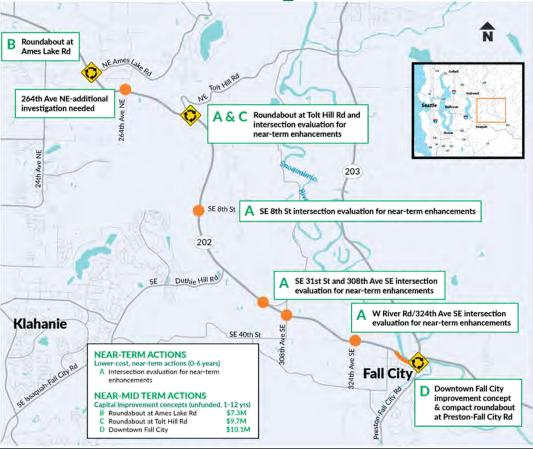


SR 202 - Tolt Hill Road





SR 202 Corridor Study Recommendations



SR 202 Corridor Studies - Next Steps

Final Engagement / Outreach

- 2nd (Final) Stakeholder Committee Meeting December 9, 2021
- Fall City Community (FCCA) Briefing January 2022 Tonight!
- Website / Public outreach

Draft & Final Report

Final Report (Winter 2022)

Incorporate Strategies/Recommendations into Local / Regional Plans

PSRC / King County – Fall City Community

Pursue Grant Funding Opportunities for design & Implementation



SR 202 Corridor Studies

Contacts

Maan Sidhu: Maan.Sidhu@wsdot.wa.gov

Thomas Noyes: Thomas.Noyes@wsdot.wa.gov

Study Website:

https://wsdot.wa.gov/planning/studies/sr202/multimodal-planning/home